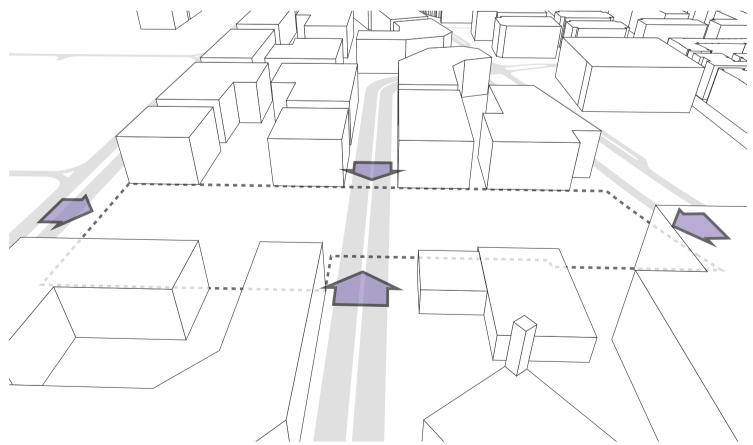


SITE AND CONSTRAINTS

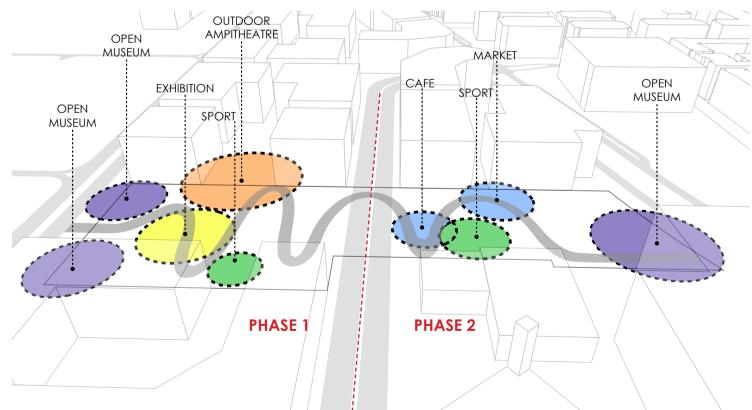
The proposed area is bounded by major roads to the North West and South East of the site and its immediate contextual buildings having a maximum height of **33m** which will be used as reference.

A **6m** offset is also taken from the proposed site boundary to respect the surrounding context and road networks while allowing for possible accessibility in and around the project



MAJOR VIEWPOINTS

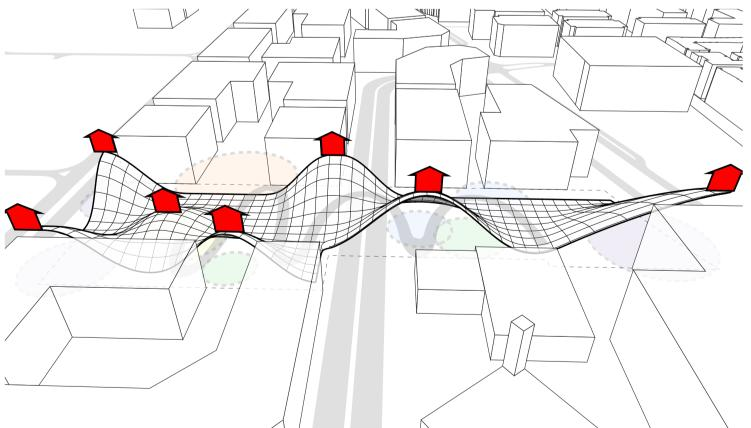
We identify the significant angles from which the site and proposed sculpture will be engage with and after careful consideration, propose entries from the North West and South East points.



ACTIVITY NODES, PHASING & CIRCULATION

The project can be split into two phases through the use of the dividing highway.

In doing so, and considering the process of engagement and interaction, we propose a linear division of programs that run the length of the site with a meandering footpath note. that connects the activities.



ACCOMMODATING PROGRAM AND SHADING

To create the sculpture and make room for covered spaces, the site is divided into a linear grid of 6m and key points are elevated to a constrained height of 33m. This process creates an undulating landscape that mimics the sand dunes in Abu Dhabi and its reminiscent historical note.